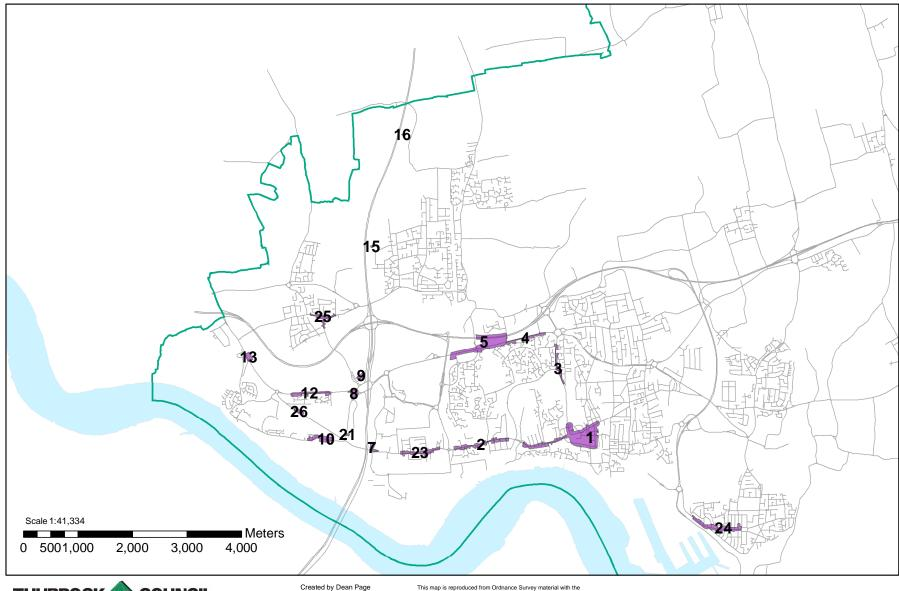
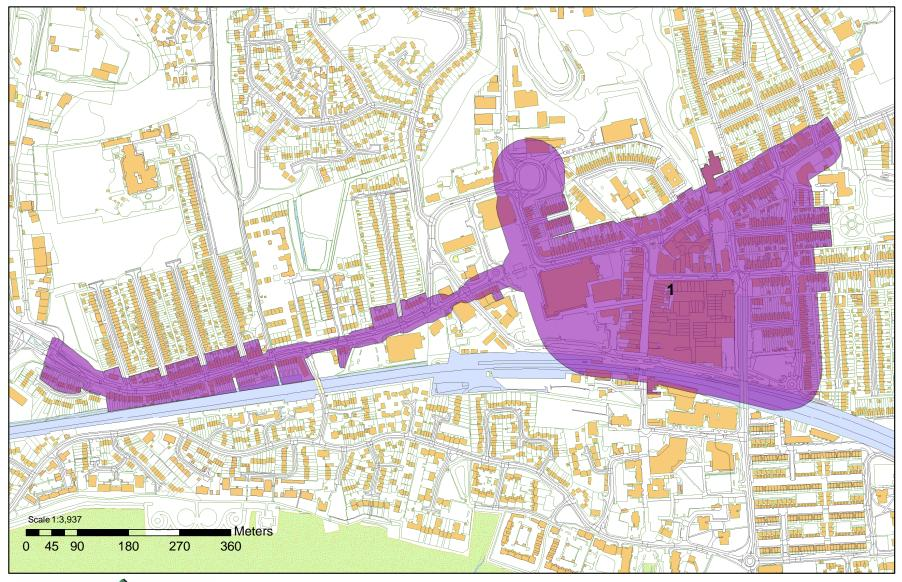
Thurrock AQMA Summary & Pollutant Declarations

AQMA No.	Pollutant	Description of Air Quality Management Area
1	NO ₂	Grays town centre and London Road Grays
2	NO ₂	London Road South Stifford and adjoining roads
3	NO ₂	East side of Hogg Lane and Elizabeth Road
4	NO ₂	West of Chafford Hundred Visitor Centre
5	NO ₂ and PM10	Warren Terrace, A13 and A1306
7	NO ₂ and PM10	Hotels next to M25
8	NO ₂ and PM10	Hotel next to Junction 31 of the M25
9	NO ₂	Hotel next to Junction 31 of the M25
10	NO ₂ and PM10	London Road Purfleet near to Jarrah Cottages
12	NO ₂	Watts Wood estate next to A1306
13	NO ₂	London Road Aveley next to A1306
15	NO ₂	Near to M25 on edge of Irvine Gardens, South Ockendon
16	NO ₂	Next to M25 off Dennis Road
21	NO ₂	Hotel on Stonehouse Lane
23	NO ₂	London Road West Thurrock
24	NO ₂	Tilbury Calcutta Road, Dock Road & St Chads Road
25	NO ₂	Aveley High Street & Ship Lane
26	NO ₂	Purfleet By-pass

Thurrock AQMA's (Overview of all 18 AQMA's)



THURROCK COUNCIL www.thurrock.gov.uk Created by Dean Page Pollution Control Public Protection Department This map is reproduced from Ordnance Survey material with the permission of Ordnance Survey on behalf of the Controller of Her Malesty's Stationery Office 6 Crown copyright. Loadhortsed reproduction infinges Crown copyright and may lead to prosecution or civil proceedings. 100025477 2016.

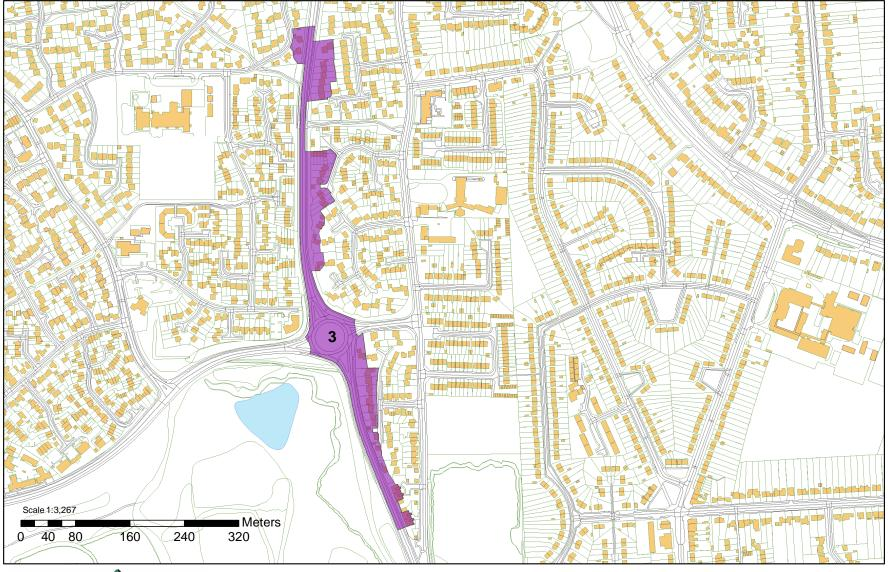


Created by Dean Page Pollution Control Public Protection Department This map is reproduced from Ordnance Survey material with the permission of Ordnance Survey on behalf of the Controller of Her Majesty's Stationery Office of Crown copyright. Unauthorised reproduction infringes Crown copyright and may lead to prosecution or civil proceedings. 1002C4547 2016.



Created by Dean Page Pollution Control Public Protection Department

This map is reproduced from Ordnance Survey material with the permission of Ordnance Survey on behalf of the Controller of Her Majesty's Statenorey Office © Crown copyright. Inauthorised reproduction infringes Crown copyright and may lead to prosecution or cvi i) proceedings. 100025477 2016.



Created by Dean Page Pollution Control Public Protection Department

This map is reproduced from Ordnance Survey material with the permission of Ordnance Survey on behalf of the Controller of Her Majeay's Statemeny Office 9 Crown copyright. Insulhorised reproduction infringes Crown copyright and may lead to prosecution or civil proceedings. 100025472 2016.



Created by Dean Page Pollution Control Public Protection Department This map is reproduced from Ordnance Survey material with the permission of Ordnance Survey on behalf of the Controller of Her Majesty's Stationery Office © Crown copyright Unauthorised reproduction infringes Crown copyright and may lead to prosecution or civil proceedings. 100025457 2016.

5 4 Scale 1:3,000 Meters 140 210 280 35 70 0

AQMA 5: Grays, Chafford Hundred, North Stifford, Pilgrims Lane Roundabout, (A1306)

THURROCK OCUNCIL www.thurrock.gov.uk Created by Dean Page Pollution Control Public Protection Department This map is reproduced from Ordnance Survey material with the permission of Ordnance Survey on behalf of the Controller of Her Malesy's Stationery Office Crown copyright. Loaruhorised reproduction infinges Crown copyright and may lead to prosecution or civil proceedings. 100025477 2016.



Created by Dean Page Pollution Control Public Protection Department This map is reproduced from Ordnance Survey material with the permission of Ordnance Survey on behalf of the Controller of Her Majesty's Stationery Office © Crown copyright. Unauthorised reproduction infringes Crown copyright and may lead to prosecution or civil proceedings. 100025457 2016.



THURROCK COUNCIL

Created by Dean Page Pollution Control Public Protection Department This map is reproduced from Ordnance Survey material with the permission of Ordnance Survey on behalf of the Controller of Her Majesty's Stationery Office 6 Crown copyright Loardhorsde reproduction infringes Crown copyright and may lead to prosecution or civil proceedings. 100025477 2016.

AQMA 9: West Thurrock, The Thurrock Hotel (Jct 31 of M25)



www.thurrock.gov.uk

Created by Dean Page Pollution Control Public Protection Department

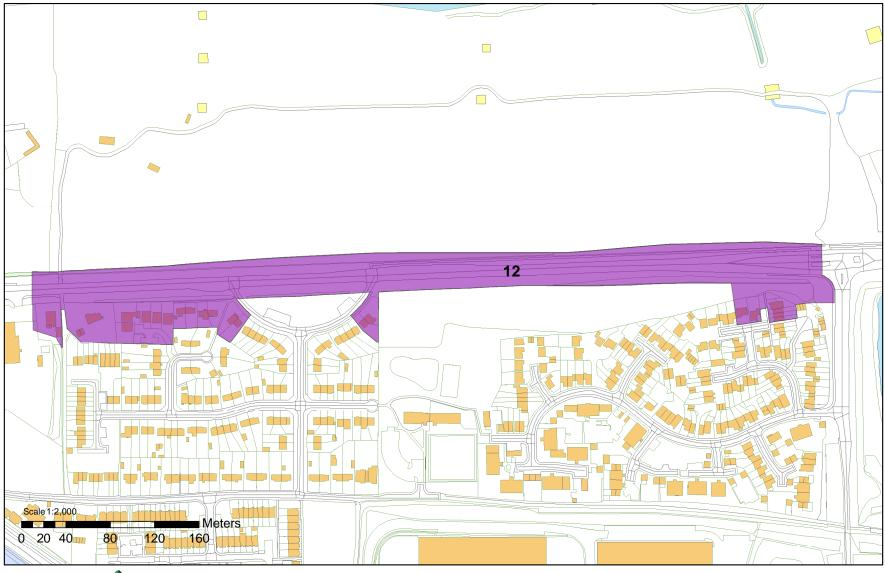
This map is reproduced from Ordnance Survey material with the permission of Ordnance Survey on behalf of the Controller of Her Majesty's Stationery Office © Crown copyright. Loaruhorised reproduction infringes Crown copyright and may lead to prosecution or civil proceedings. 100025447 2016.



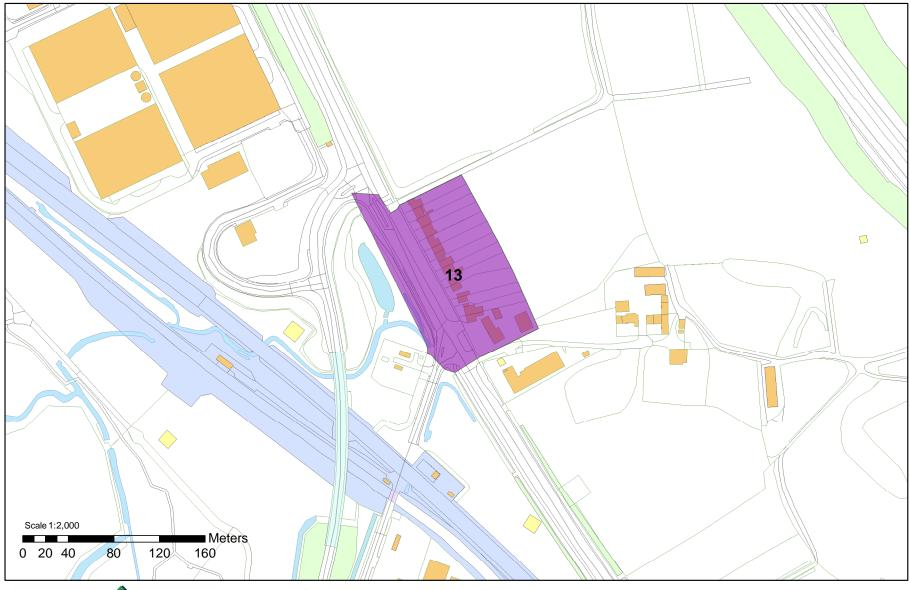
Created by Dean Page Pollution Control Public Protection Department

This map is reproduced from Ordnance Survey material with the permission of Ordnance Survey on behalf of the Controller of Her Majesty's Stationery Office (2 Crown copyright Unauthorised reproduction infringes Crown copyright and may lead to prosecution or civil proceedings. 1002/547/2016.

AQMA 12: Purfleet / West Thurrock, Watts Crescent (A1306)



THURROCK COUNCIL www.thurrock.gov.uk Created by Dean Page Pollution Control Public Protection Department This map is reproduced from Ordnance Survey material with the permission of Ordnance Survey on behalf of the Controller of Her Malesity Stationery Office & Crown copyright. Unsuthoread reproduction infringes Crown copyright and may lead to prosecution or civil proceedings. 10025547 2016.

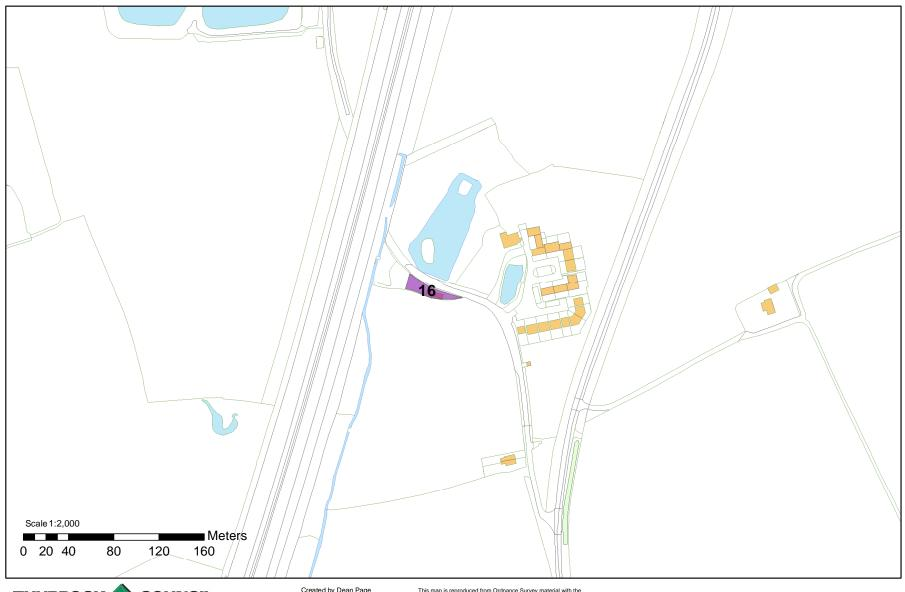


Created by Dean Page Pollution Control Public Protection Department This map is reproduced from Ordnance Survey material with the permission of Ordnance Survey on behalf of the Controller of Her Majesty's Stationery Office & Crown copyright. Unsulthorsed reproduction infringes Crown copyright and may lead to prosecution or civil proceedings. 100025477 2016.



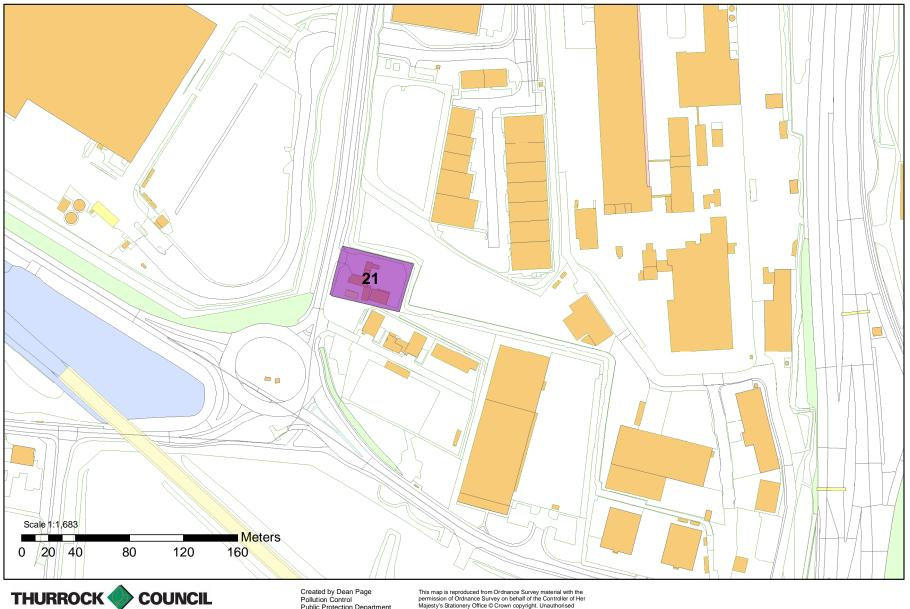


Created by Dean Page Pollution Control Public Protection Department This map is reproduced from Ordnance Survey material with the permission of Ordnance Survey on behalf of the Controller of Her Majasty's Stationery Office @ Crown copyright. Unsurborised reproduction infringes Crown copyright and may lead to prosecution or civil proceedings. 100025477 2016.



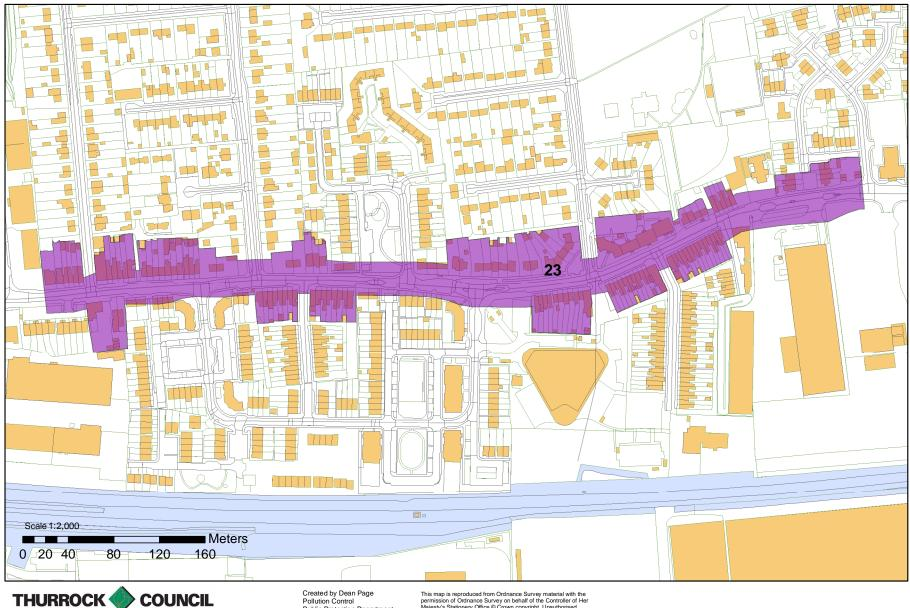


Created by Dean Page Pollution Control Public Protection Department This map is reproduced from Ordnance Survey material with the permission of Ordnance Survey on behalf of the Controller of Her Majesty's Stationery Office © Crown copyright Unauthorised reproduction infringes Crown copyright and may lead to prosecution or civil proceedings. 100025457 2016.



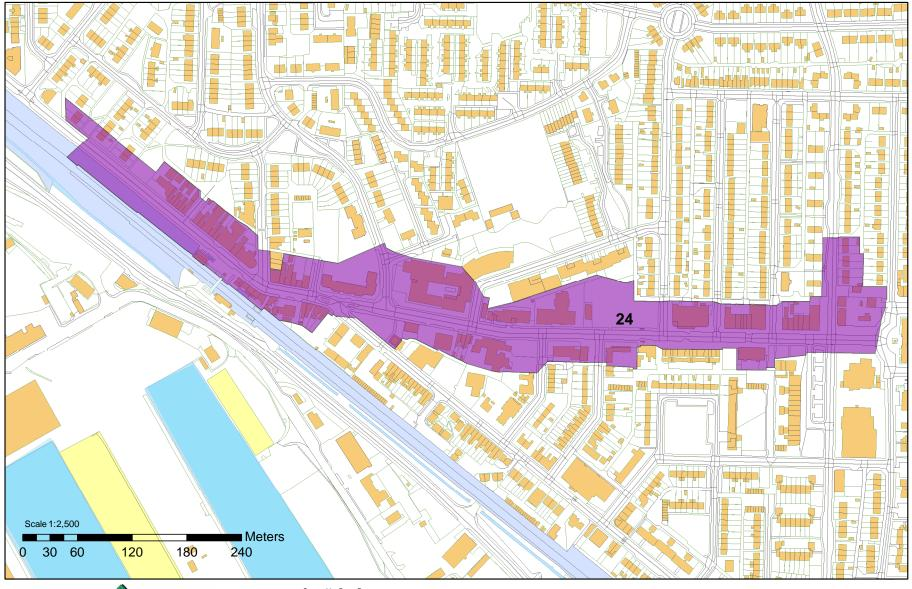
Created by Dean Page Pollution Control Public Protection Department

This map is reproduced from Ordnance Survey material with the permission of Ordnance Survey on behalf of the Controller of Her Majesty's Stationery Office C frown copyright. Unauthorised reproduction infringes Crown copyright and may lead to prosecution or civil proceedings. 100025477 2016.

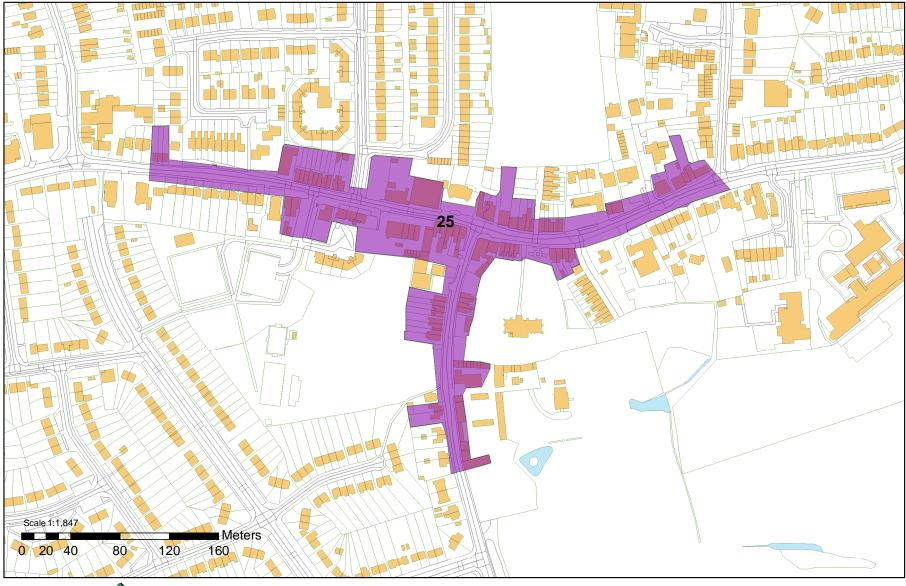


Created by Dean Page Pollution Control Public Protection Department

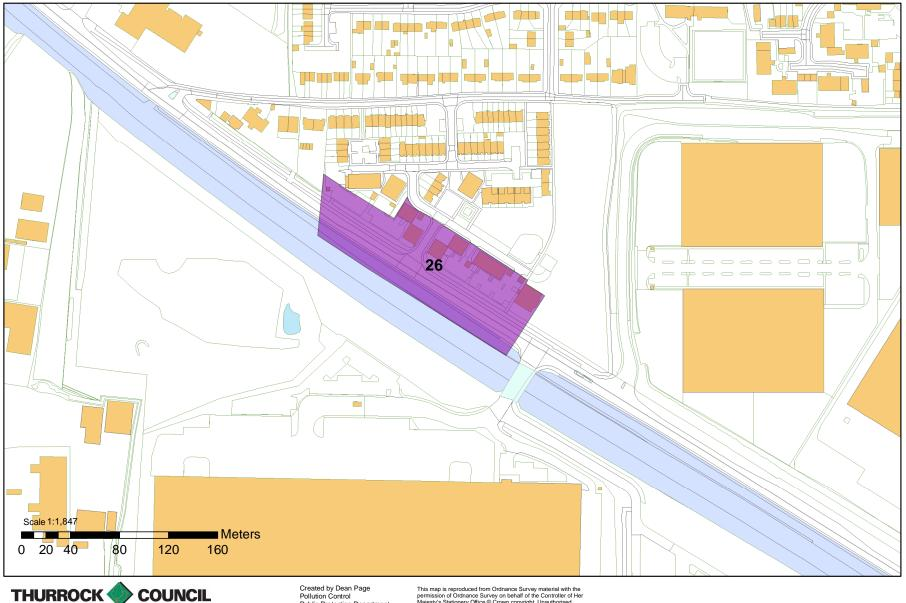
This map is reproduced from Ordnance Survey material with the permission of Ordnance Survey on behalf of the Controller of Her Majesty's Stationery Office © Crown copyright. Unauthorised reproduction infringes Crown copyright and may lead to prosecution or civil proceedings. 100025457 2016.



Created by Dean Page Pollution Control Public Protection Department This map is reproduced from Ordnance Survey material with the permission of Ordnance Survey on behalf of the Controller of Her Majesty's Stationery Office © Crown copyright. Unauthorised reproduction infringes Crown copyright and may lead to prosecution or civil proceedings. 100025457 2016.



Created by Dean Page Pollution Control Public Protection Department This map is reproduced from Ordnance Survey material with the permission of Ordnance Survey on behalf of the Controller of Her Majesty's Stationery Office & Crown copyright. Unauthorised reproduction infringes Crown copyright and may lead to prosecution or civil proceedings. 10025475/2016.



Created by Dean Page Pollution Control Public Protection Department

This map is reproduced from Ordnance Survey material with the permission of Ordnance Survey on behalf of the Controller of Her Majasty's Stationery Office 6 Crown copyright Loauthorised reproduction infinges Crown copyright and may lead to prosecution or cvi proceedings. 100025472 2016.